# Coastal and Marine Ecological Classification Standard (CMECS 101)

Mark Finkbeiner
NOAA Office for Coastal Management

Presented at the SECART Habinar Series
18 May 2017



# What Is CMECS?

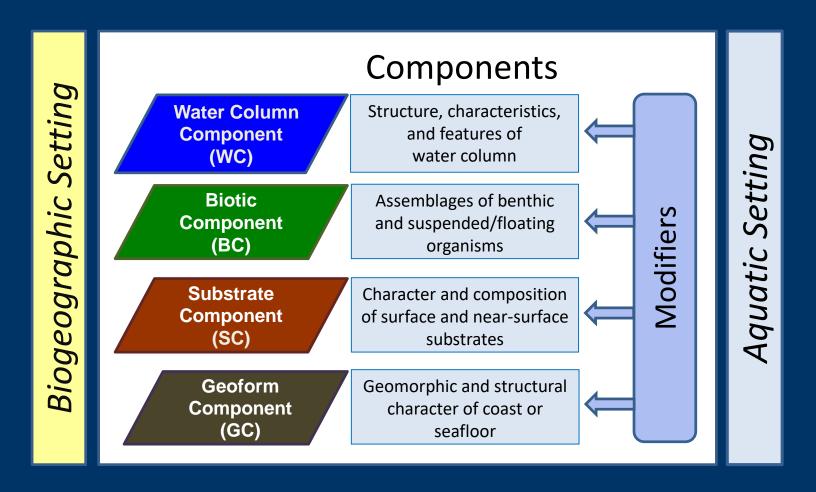
#### What CMECS is:

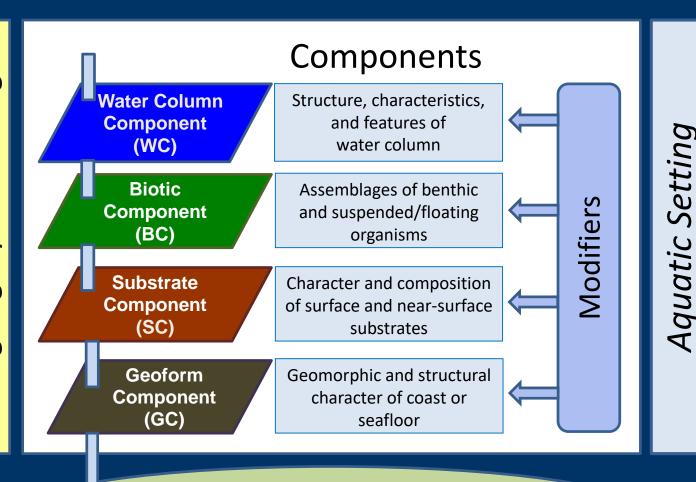
- A catalog of terms
- A framework for organizing observational information

#### What CMECS is not:

- A mapping protocol
- An analytical method for comparing ecosystem units

# **CMECS Structure**





**Biotope:** Combination of abiotic features and associated species

# **Underwater Video Example**

#### **Biogeographic Setting:**

Northern Gulf of Mexico

#### **Aquatic Setting:**

Marine Nearshore Subtidal

#### **Biotic Component** (BC):

Class: Aquatic Vegetation Bed

Subclass: Rooted Vascular Vegetation

Biotic Group: Seagrass Bed

Biotic Community: Thalassia Seagrass

Co-Occurring Element: Leathery or Leafy Macroalgae

#### **Substrate Component (SC):**

Class: Unconsolidated Mineral Substrate Subclass: Fine Unconsolidated Substrate

Group: Sand

#### **Geoform Component** (GC):

Physiographic Setting: Coastal Complex

Level 1 Geoform: Lagoon



Gulf of Mexico Image: C. Moses

Water Column Component (WC): Not used

## Where Would You Use CMECS?

All waters, substrates, biotic communities, and structural features of the coastal and marine realms extending:

- Landward To tidal splash zone of coasts, intertidal and brackish wetlands, and deep waters of Great Lakes
- Up river or estuary To head of tide, where tide is > 0.2 ft (0.06 m) for at least part of month
- Seaward To deep ocean, including all continental and oceanic waters and bottom areas

# Why CMECS

- Accommodates biological, geological, chemical, and physical data in single structure
- Complies with Federal Geographic Data Committee standards and other accepted approaches
- It's scale and sensor-independent and suitable for multiple methods

Facilitates data sharing and integration

# Source Data Accomodated by CMECS

- Multi-spectral Imagery
- Acoustic Backscatter
- Grabs/Cores
- Satellite Oceanographic Data
- LIDAR Elevation and Intensity
- Videography
- Bathymetric DEMs
- Buoy Data
- CTD Samples
- ADCP





# **Attributing Observations and Mapping**

- Spatial Dominance
- Co-occurring Elements
- Scale or Minimum Mapping Unit
- Provisional Units
- Ephemeral Units

No requirement to use units or components for which you don't have data

No requirement to remove more detailed information

# Source Data Information (Metadata) Relevant to CMECS


- Date/Time
- Coordinates
- Spatial Reference
- Depth
- Spatial Resolution
- Wavelength/Frequency
- Observational Method/Technology
- Pre-processing Steps
- Point of Contact



# **Integrating Components**



Geodatabase (example CA\_sfb11.gdb)



Water Column Component (ex. Continuous or Thematic Raster)



Substrate Component (ex. Point Vector)



Biotic Component (ex. Polygon Vector)



Geoform Component (ex. Polygon Vector)

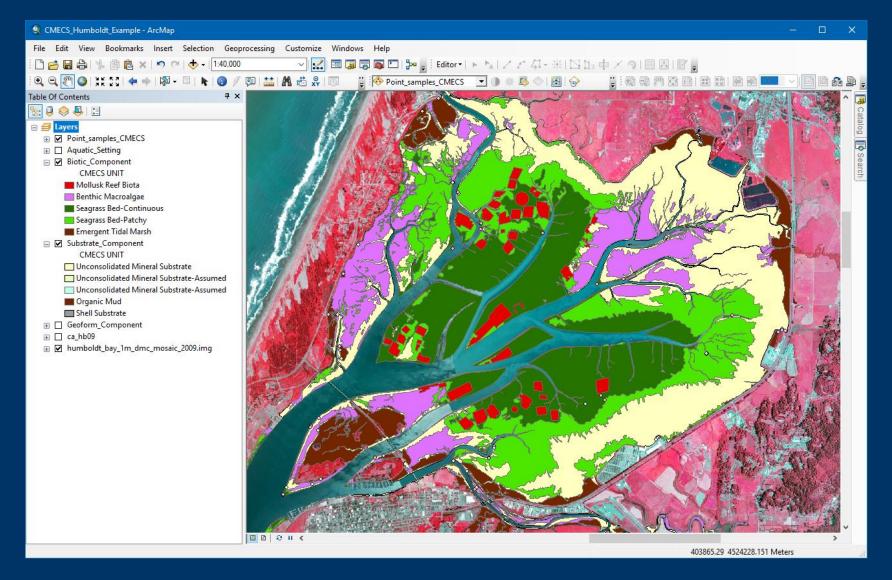


Aquatic Setting (ex. Line Vector)

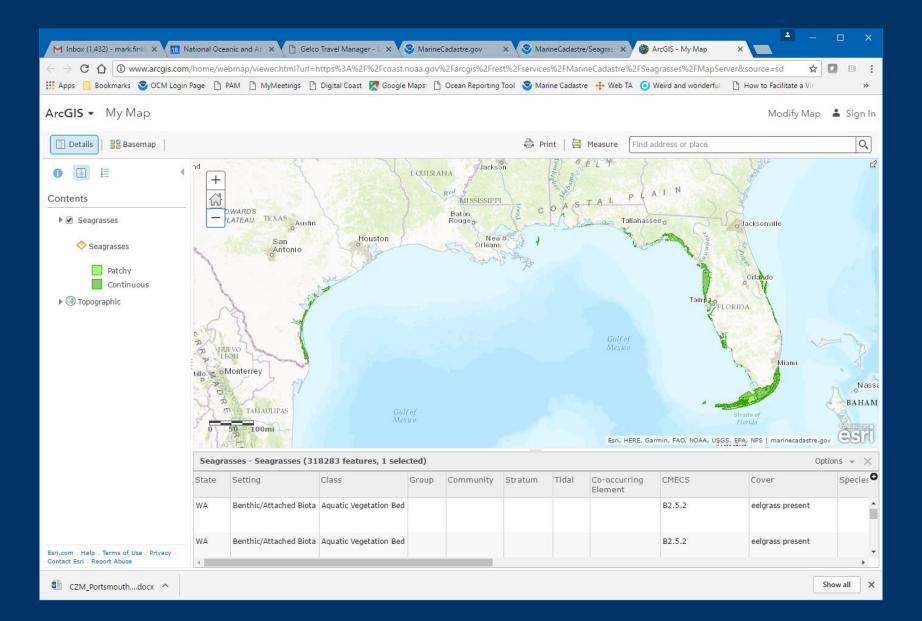


Biogeographic Setting (ex. Polygon Vector)

# Multiple Component Layers in Single Project Humboldt Bay, California



# **Integrating Seagrass Data from Many Projects**



# Supporting Users

#### Technical support

- Technical guidance documents
- Coding system
- Crosswalks to other commonly used classifications
- Crosswalk tool

#### CMECS update process

- Web-based comment logging
- Peer-review process outline developed
- Comment/modification review guidance completed

# Supporting Users

#### **Products**

New data sets available on Digital Coast

#### Contract specifications\*

- SOW language
- Example deliverables
- Metadata guidance







### Resources

CMECS Web Site
iocm.noaa.gov/cmecs

CMECS Unit Catalog
www.cmecscatalog.org

Contact Information

nos.ocm.cmecs\_ig@noaa.gov

User Community List-Serve nos.ocm.cmecs\_list@noaa.gov

